

MEMO

TO: Planning Commission

FROM: Curtis Hindman, Interim Community Development Director

DATE: April 3, 2023

RE: Rezoning- 1.501 acres - 122 Rock House Road

Current Zoning - Office Institutional (OI) Proposed Zoning - Commercial (GC)

Located with the Downtown Hwy 16 Overlay District

Background

The City of Senoia received an application to amend the Zoning Map for the above referenced tract known as 122 Rock House Road. The property is approximately 1.501 acres and is currently zoned Office Institutional. The subject property is also currently vacant undeveloped land and has utility lines that cross through it from the previous alignment of Rock House Road. The applicant plans to build a multistory building with approximately 20,247 square feet of commercial retail and office space with associated parking, landscaping and improvements.

Administrator's Report

The applicant is proposing to rezone **1.501** acres from **OI to GC.** In consideration of this rezoning, the following questions should be considered:

1. The existing land uses and zoning classification of nearby property. –

The adjacent zonings are R40, OI, GC and IC. The map below shown the subject property and adjacent lots zoning. See zoning map below.

The adjacent land uses area mixed use, single family residential and commercial and can be seen in the map below.

Current Zoning Map:



Future land use map:



2. The suitability of the subject property for the zoned purpose.

The land appears to be suitable for development. There is a utility currently crossing the lot diagonally but will be relocated by the owner prior to development.



3. The extent to which the property values of the subject property are diminished by the particular zoning restrictions.

Currently the tract can be developed Office Institutional but that zoning will not allow the owner to have the proposed retail. Rezoning to General Commercial will allow the applicant to have the desired retail and still support rental retail or office space above.

4. The relative gain to the public, as compared to the hardship imposed upon the individual property owner.

Possible Public Gain: The development of commercial retail space and office space in Senoia that meets the overlay district.

Possible Hardships: There does not appear to be any hardships for the property owner or adjacent owners.

5. Whether the subject property has a reasonable economic use as currently zoned.

The existing zoning of the tract will allow the applicant to develop office space but will not allow the intended commercial retail use.

6. Whether the proposed zoning will be a use that is suitable in view of the use and development of adjacent and nearby property.

The tracts across Rock House Road that also front on Hwy 16, are zoned and used as general commercial and office today. This tract fronts on Hwy 16 and is an appropriate place for general commercial or office institutional based on the surrounding uses and zoning. The map below shown the corridor along Hwy 16 in the area is largely commercial.



7. Whether the zoning proposal will adversely affect the existing use or usability of adjacent or nearby property.

The use and usability of neighboring properties is not expected to be negatively impacted by this development.

8. Whether the zoning proposal is in conformity with the policies and intent of the land use element of the Comprehensive Plan.

The proposed general commercial use does not match the land use element of the comprehensive plan which shows this tract as mixed use. However the future land use map shows that the Hwy 16 corridor has the following anticipated uses: Commercial, Mixed Use, Residential and Public Institutional, and this tract is shown as adjacent to proposed commercial future land use area.

9. Whether the zoning proposal will result in a use, which will or could cause excessive or burdensome use of existing streets, transportation facilities, utilities, or schools.

This proposed drive serving this site will be from Rock House Road and will meet GA DOT separation requirements from the intersection with Hwy 16. The site can be served by Senoia water and sewer and is not expected to impact the school system as this is not a residential development.

10. Whether there are other existing or changing conditions affecting the use and development of the property, which give supporting grounds for either approval or disapproval of the zoning proposal.

None conditions exist or are known to staff.

11. Whether the subject property contains jurisdictional wetlands of the United States. If so, the applicant will be required to document permit approval for the proposed development from the U.S. Army Corps of Engineers before any formal action can be taken on the zoning proposal.

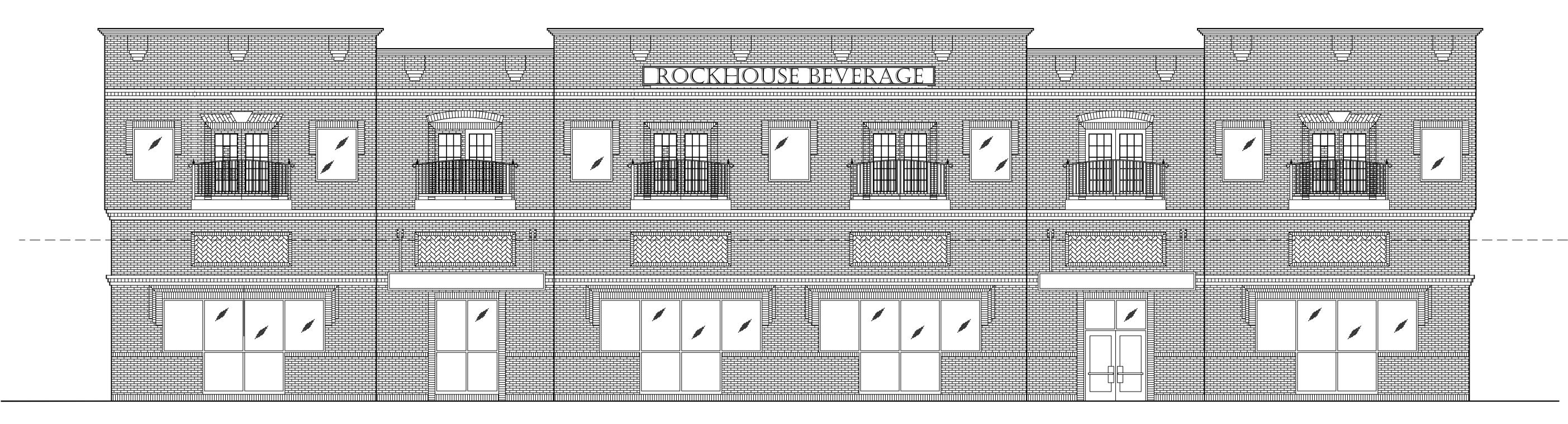
No known state waters exists on the site.

12. Whether the subject property may be large enough to qualify as a Development of Regional Impact. If so, then an application for Review must be filed with the Regional Development Center.

The development as proposed is below the thresholds for DRI for commercial development. Applicant is proposing to build a two story building with approximately 10,125 square feet of commercial retail on the first floor and with six (6) office suites above each approximately 1,687 square feet. The total proposed is approximately 20,247 total square feet.

Threshold for DRI:

Total square footage of 300,000 (commercial)



3/16"=1'-0"

A NEW LOCATION FOR ROCKHOUSE BEVERAGE

ROCKHOUSE ROAD at HIGHW, SENOIA, GEORGIA 30276

ROSE & REID DESIGN ASSOCIATES, P.C.

404 STURDIVANT COURT PEACHTREE CITY, GEORGIA

RRDA@BELLSOUTH.NET

this drawing is the property of the architect and may not be reproduced or used without his written

PHONE: 770-653-7732

issue date\revisions

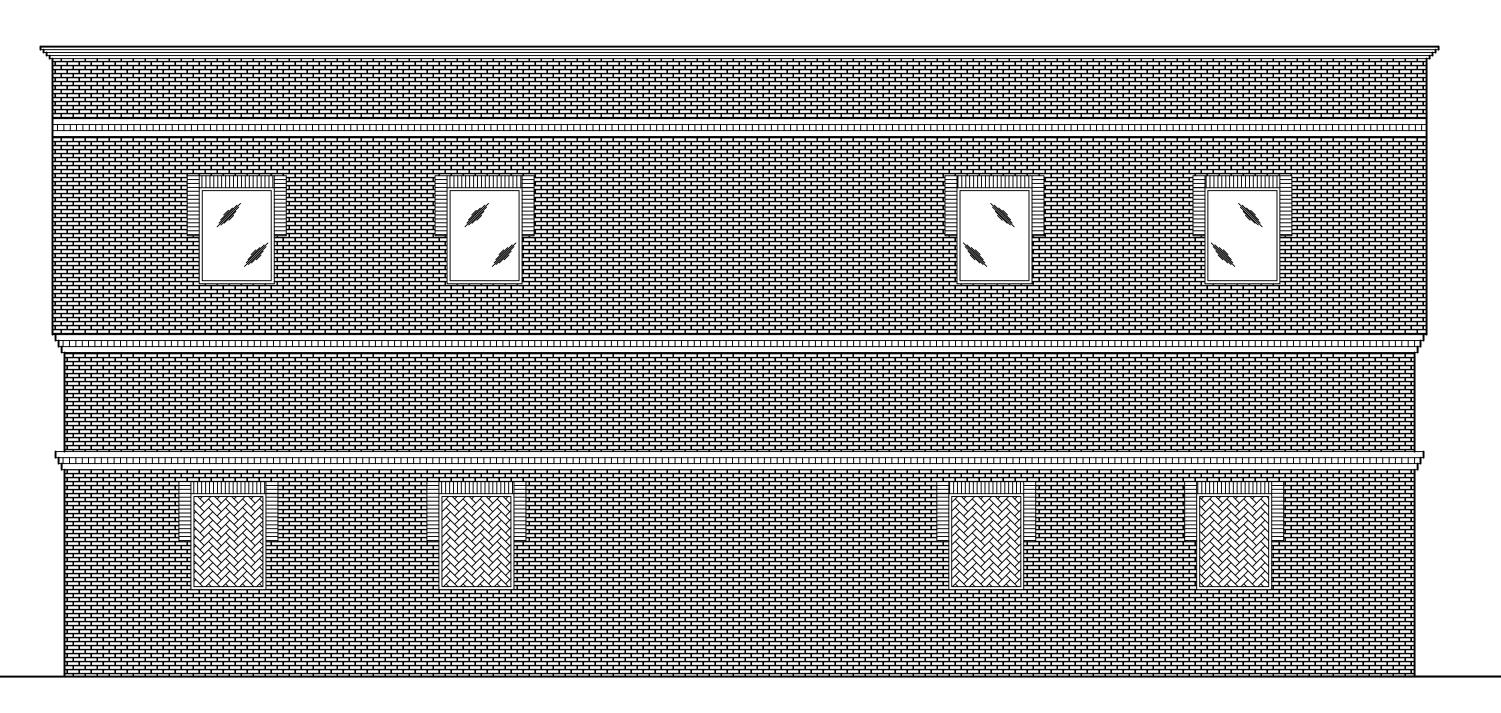
project name

A NEW LOCATION
FOR
ROCKHOUSE
BEVERAGE

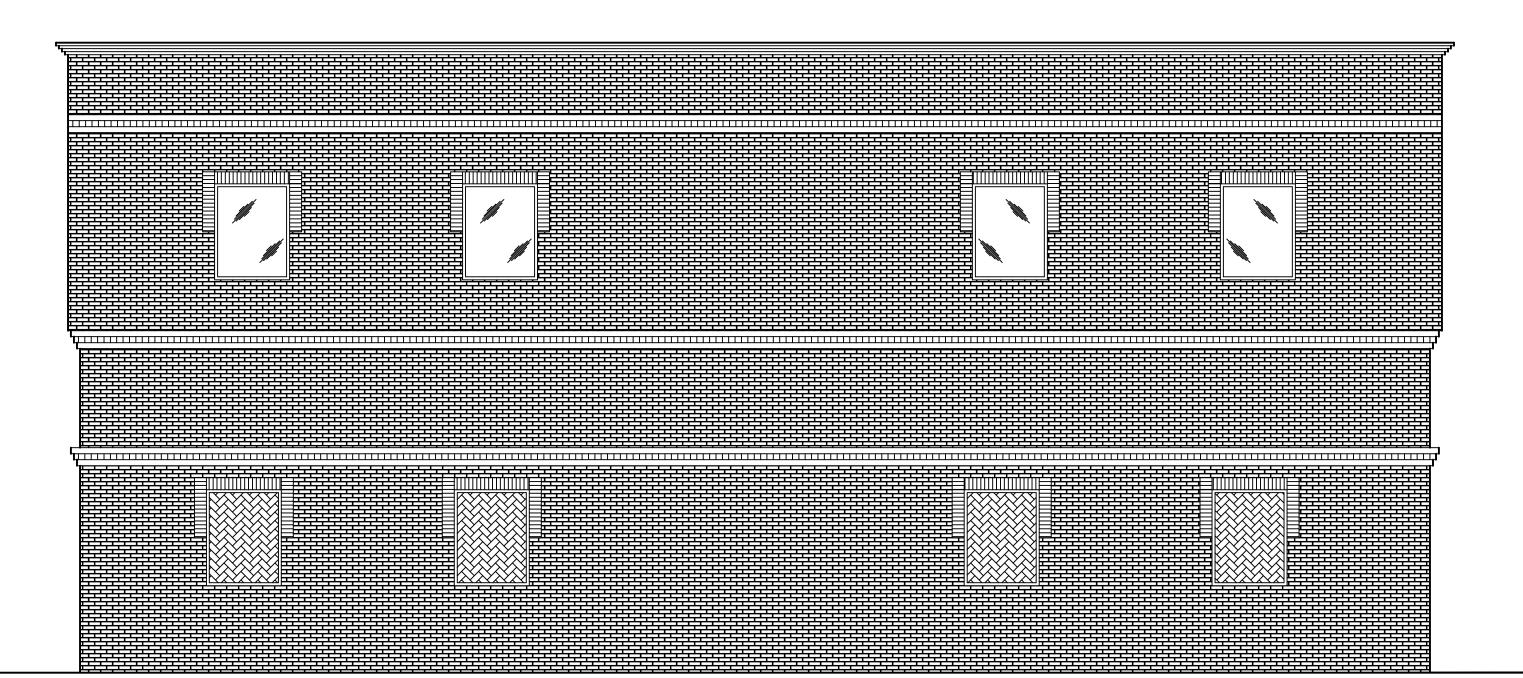
EXTERIOR
ELEVATIONS

drawn
JMF
checked
JMF
project no.
RRDA-23-022
date
03/27/2023
sheet no.

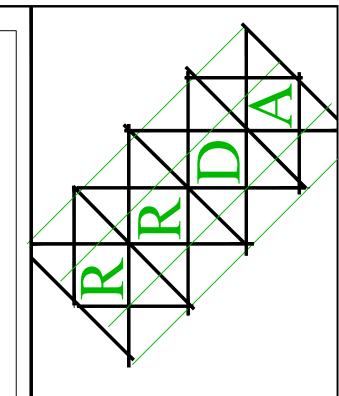
122 ROCK HOUSE ROAD



LEFT SIDE ELEVATION 3/16"=1'-0"



RIGHT SIDE ELEVATION



404 STURDIVANT COURT PEACHTREE CITY, GEORGIA PHONE: 770-653-7732

RRDA@BELLSOUTH.NET

this drawing is the property of the architect and may not be reproduced or used without his written permission.

NE



A NEW LOCATION FOR ROCKHOUSE BEVERAGE

EXTERIOR ELEVATIONS

